# Eloquent Transmogrification of Planetary Image, Haughtiness and Spacecraft at The Resplendent Rack of The Derogatory Scenario of Planet

Sritha Zith Dey Babu<sup>1</sup>, Digvijay Pandey<sup>2</sup>, Vipul Narayan<sup>3</sup>

<sup>1</sup>Chittagong Independent University, Chittagong, Bangladesh <sup>2</sup>Department of Technical Education, Kanpur, India <sup>3</sup>M.M.M University of Technology, Gorakhpur, India

Abstract - In this interconnectivity, arena peoples are not in the stage of last in first out. Peoples are now thinking about the outside border of the total system. Solar system is now a big bomb for the latest community of earth, Massive peoples of the earth are thinking now to go to other planets for playing their livelihood with a suitable atmosphere. But, it is not much easy as of now peoples are thinking to go. We need to work a lot behind this to establish a successful mission. Many agencies are now taking part in that to easily replicate the scenario of earth's vision. Before jumping to any decision like that we need to do a lot of tasks by the sight of the planet. Image processing is one of the crucial part of that scenario. Because, without the clear and very processed image we can't go anywhere as we can fall into a big danger. Planet orbital information, physical characteristic, and atmosphere behavior are the key terms of that kind of mission like going to others planet. We need a very accurate calculation and methodology before leaving. In this paper, we are going to introduce the total system observation and about how to process kinds of issues like that. The goal of this paper is all about the prediction of planet distance, spacecraft behavior by which peoples can get a preliminary view of the planetary system.

Keywords: Data-Drilling, Histo-Channel, Scale-Process, Hometools, Evoulutionaly-algo.

#### I. INTRODUCTION

In this planetary arena, we are just thinking that it is merely a simple task to establish anything or manipulation of any kind of mission. But, the backend work of any kind of space mission is very crucial and most difficult cause there are so many things that always happen which are need improvisation of some new algorithms. We need to remember that we are dealing with something which is from outside of our known border means earth. We are now connecting with outside of our main system. That's why a huge knowledge about the planet and total solar system in crying need. As far as previous knowledge data analyzation is also the most relevant part of this system. Now, we are using genetic algorithms perhaps of an evolutionary algorithm for getting the uttermost value of some parameters like planet velocity, Orbital speed of different height, distance from other objects, escape

velocity, etc. We propose an appearance-based along-route localization algorithm that relies on robust place recognition by matching image sequences instead of individual frames"(Grixa,2018). We already have read some articles about the planet system and their oxygen production in the moon. And, we also always see some images of planets which are sometimes made to believe us fiction or unreal. But, we all need to know the main fact of there. Utilizing the scope of web space telescope and other tools we all can gather some images and information about planets, although its not good enough to brief any planet accurately. That's why we need to process the images with some tools of information technology and always need to drill with data from different sources. We use a common conversion point (CCP) stacking of Ps receiver functions to image the crustal structure"(Caldwell,2013). Here, we are going to process a Neptune image and will predict its distance from earth using a genetic algorithm. Although the spacecraft option will be in a part of this paper. Real images of planetary terrain and a semi-physical planetary landing simulation platform are utilized to test the performance of the approach"(Yu,2014).

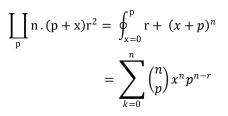
## II. MATERIALS AND METHODOLOGY

The impactful materials and methodology can gather the drill data. In case of solving our problems, we can use a node system. This one will be a very new methodology with simple open-source materials by which anyone can take some enthusiasm for taking a part of research about the planet system. The center of the summit is slightly depressed topographically "(Guzewich, 2016). Neptune has the rank of eight in the solar system and has also the recognition as the farthest planet from the sun. It also has a massive diameter than other planets for which it is the 4<sup>th</sup> massive diameter planet I the system. Its orbital period is 165 years, distance from the sun is 4.495 billion kilometers. It has almost six faint rings. But, we will also show the other image of the solar system by which we can also know about how massive the system is. It's just not about some planets, there is a lot of things which are

happening continuously. Now, the distance of Pluto from earth till the year of 2030 will be shown using a genetic algorithm and the image will be processed by the TIFF system. After that, the spacecraft technology. Now, this is an era of artificial intelligence. Using AI the inner methodology is designing very highly and in a competitive way for saving astronauts lives. Using the same technology we can also simplify the normal flight mapping for not to collision with each other. For calculating the distance we need to use this equation:

$$\sum r \frac{\pi}{2} \sqrt[n]{n} \iiint_n^r D.f(x)$$
$$= r_0 + \sum_{p=1}^{\infty} \left( r_n \cos \frac{n\pi x}{H} + x_n \sin \frac{n\pi x}{H} \right)$$

Now, take some value with this equation where r is the mean radius,n is the number of the objects which are cleared it's orbital, H is the height of different location and p is the mean velocity around the sun. Using this formula we can get the future distance from the earth. Now, to get the processed image we also need to get some specific information such as velocity, diameter, mass, etc. After getting this information we can get a specific value of image paradigm and can resolve any getting image. So, we can now evaluate the original Ninox algorithm for getting a proper gamma scale. Scalable image processing can be a charm factor for this research. Thats why we are going to implement the gamma scale. Though the equation is given below:



Here's is the histogram panel of Neptune by which we can get the very accurate 3D image of Neptune:

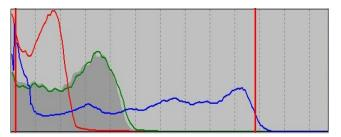


Figure 1: Histo-Channel tab view of Neptune

After analyzing this graph with RGB we can get an analysis of stream data. Stream data will give us the accuracy of processing which we can get by the webspace tele image system. After analyzing this graph with Hadoop map reducing we can get an output by which it will be more easier than other techniques. So, we need to part the whole graph with two nodes. Such as master node and slave node. Each master node will carry three slave nodes where the orbital speed of different height will be putten. And each slave node will minimize the total graph with real-time simulation. Here is the output given below:

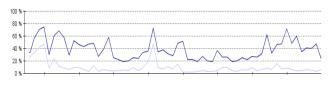


Figure 2: Real-time simulation

And here is the gamma scale given below which can give an improvisation of processing total view of image:

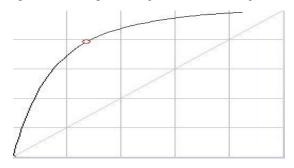


Figure 3: Gamma- scale tab view

Now, the latest spacecraft dragon overview which one is now using for carrying cargo in space. Recently, we have also noticed that a private spacecraft launched by SpaceX and NASA collaboration. By we don't know how difficult it is to configure. Our main aim with this methodology is to collaborate the home science which is very simple and people can also increase their interest in research about the solar system. So, we need to know some basics of a dragon capsule and its whole structure. It is a 7 passenger spacecraft. Remote sensing is an exciting, dynamic technology that is transforming Earth the sciences"(Khorram, 2016).




Figure 4: Real-time view of ISS III. RESULT AND DISCUSSION

After getting all of this value we get the final image of Neptune. But, it's very important to set the vector analyzation in case of getting the roaster image of any planet. This image will help peoples to get the latest knowledge about Neptune and to create animation by which others will get the small scenario of this planet. For more than a decade there has been a push in the planetary science community to support interoperable methods for accessing and working with geospatial data"(Hare,2018). In this joint effort co-authored by a landscape architect, a historian of science and a geochemist"(Arènes,2018).Here is the image given below:



Figure 5: Final image of Neptune

Now, another part is to predict the distance from earth till 2030. To get this value we used a genetic algorithm. By implementing this procedure youth researchers can easily process the image of planets and can see or observe the total view (Sritha Zith Dey Babu, 2020) Genetic algorithm gives the predictable distance of Neptune from the earth at any position with integral value carrying peak and packet size. Here is the output:

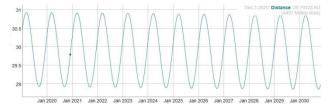


Figure 6: Distance using GA

## IV. CONCLUSION

It's not an easy task to simulate all these things at once. That's why from our perception we must say that strong planning and methodology can only do this kind of project easier to establish otherwise it will be very difficult. As we said earlier that our main aim is to make the collaboration with people and home science which one is very important in this era. In this paper, we have done the application of home science and modern form science very straighty and sharply. Astromoy is not just about space or other things. Here we pretend that there are also so many things that need to do a mission successful. After reading this paper, we hope everyone will get the scope and power of data science. Data analyzation is one of the golden keys to precision. Our next project will show the world how to create an overview of a mission. So that people will get some interest and encouragement to held some mission in space. We all have to understand that how much important the solar system is for us.

#### REFERENCES

- [1] Guzewich, S. D., Abshire, J. B., Smith, M. D., Rrirs, H., Sun, X., Gentry, B. M., ... Allan, G. R. (2016). 47th Lunar and Planetary Science Conference (2016) 3046.pdf. *Lunar* and Planetary Science Conference XLVII, 46–47. https://doi.org/10.1038/ngeo2474.
- [2] Grixa, I., Schulz, P., Stürzl, W., & Triebel, R. (2018). Appearance-Based Along-Route Localization for Planetary Missions. In *IEEE International Conference on Intelligent Robots and Systems* (pp. 6327–6334). Institute of Electrical and Electronics Engineers Inc. https://doi.org/10.1109/IROS.2018.8594518
- [3] Caldwell, W. B., Klemperer, S. L., Lawrence, J. F., Rai, S. S., & Ashish. (2013). Characterizing the Main Himalayan Thrust in the Garhwal Himalaya, India with receiver function CCP stacking. *Earth and Planetary Science Letters*, 367, 15–27. https://doi.org/10.1016/j.epsl.2013.02.009
- [4] Yu, M., Cui, H., & Tian, Y. (2014). A new approach based on crater detection and matching for visual navigation in planetary landing. *Advances in Space Research*, 53(12), 1810–1821. https://doi.org/10.1016/j.asr.2013.04.011
- [5] Hare, T. M., Rossi, A. P., Frigeri, A., & Marmo, C. (2018). Interoperability in planetary research for geospatial data analysis. *Planetary and Space Science*, 150, 36–42. https://doi.org/10.1016/j.pss.2017.04.004
- [6] Arènes, A., Latour, B., & Gaillardet, J. (2018). Giving depth to the surface: An exercise in the Gaia-graphy of critical zones. *Anthropocene Review*, 5(2), 120–135. https://doi.org/10.1177/2053019618782257
- [7] Khorram, S., van der Wiele, C. F., Koch, F. H., Nelson, S. A. C., & Potts, M. D. (2016). *Principles of applied remote sensing. Principles of Applied Remote Sensing* (pp. 1–307). Springer International Publishing. https://doi.org/10.1007/978-3-319-22560-9